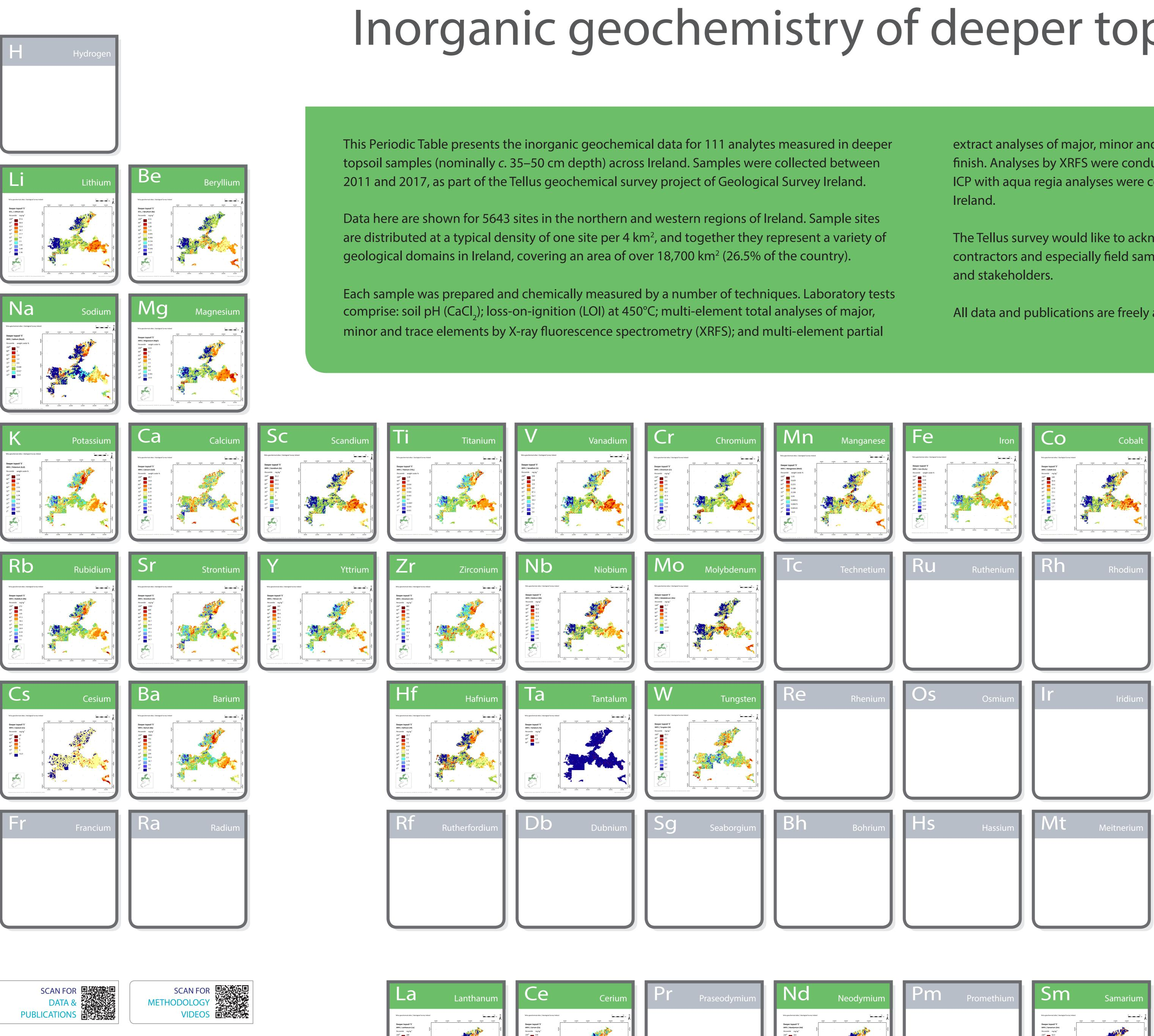
## Tellus Survey Periodic Table



Th

Geological Survey Ireland is a division of the

Department of Communications, Climate Action and Environment.

Knights, K. V. & Scanlon, E. M. 2019. Tellus Survey Periodic Table: Inorganic geochemistry of deeper topsoil in Ireland.

## Inorganic geochemistry of deeper topsoil in Ireland

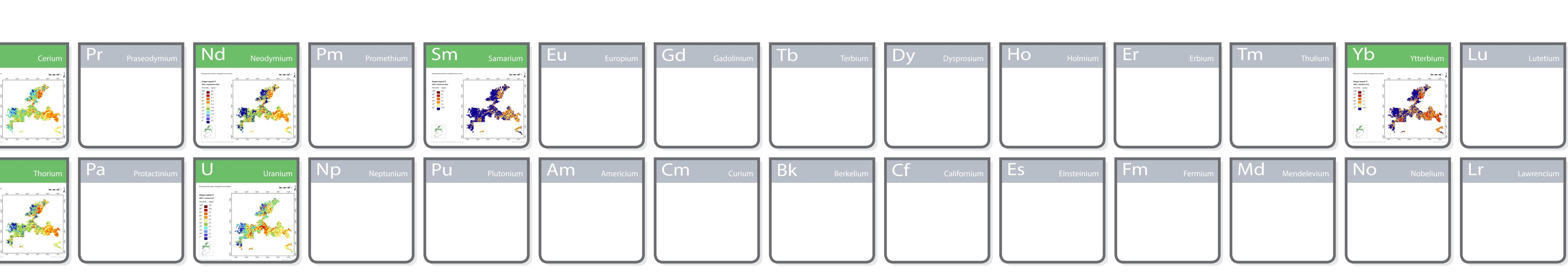
extract analyses of major, minor and trace elements by aqua regia digestion with an ICP finish. Analyses by XRFS were conducted by Malvern Panalytical Ltd., UK. Soil pH, LOI and ICP with aqua regia analyses were conducted by SGS, Canada and by ALS Minerals Ltd.,

The Tellus survey would like to acknowledge the efforts of all project partners, contractors and especially field samplers, and the kind co-operation of all landowners

60000 132000 160000 220000 260000 312000

60000 110000 160000 220000 260000

All data and publications are freely available at www.gsi.ie/tellus.

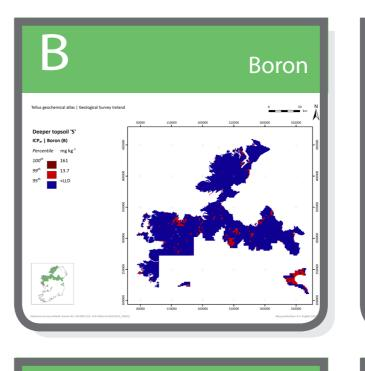


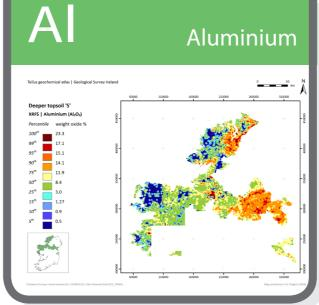
Zn

60000 120000 260000 220000 260000 310000

cal Survey Ireland

al atlas | Geological Survey Ireland






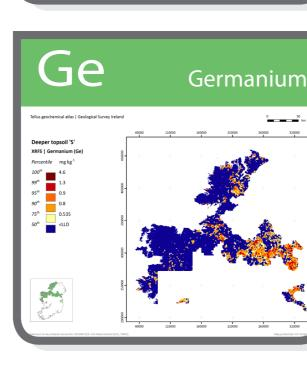
60000 120000 160000 210000 260000 33100

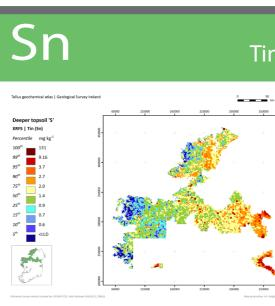
60000 110000 160000 210000 260000 310000


60


emical atlas | Geological Survey Ireland













## **Rialtas na hÉireann** Government of Ireland



**Geological Survey** Suirbhéireacht Gheolaíochta Ireland | Éireann

