



## **Monitoring Station Data Sheet**

## **Ballycar Lough, County Clare**

## **Station Details**

Site Name	Ballycar Lough
County	Clare
X,Y (ITM)	540719, 668279
Site ID	27075
Monitoring Type	GSI ACTIVE TELEMETRY
URL	https://gwlevel.ie/?place=00018_001_tl_gs
Monitoring Period	13 Mar, 2019 - Ongoing
Current Logger Datum	19.73 mAOD
Lowest Known Elevation	20.0 mAOD

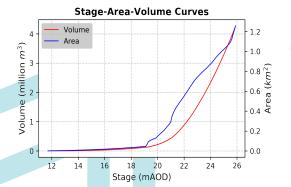




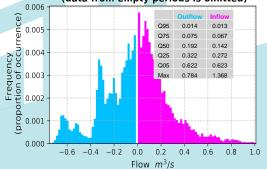
## **Peak Flood Observations**

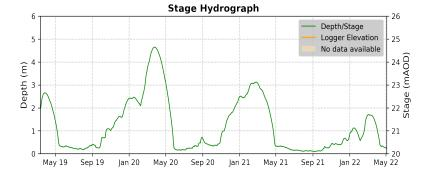
Details of the highest levels recorded by Geological Survey Ireland or external organisations (if available)

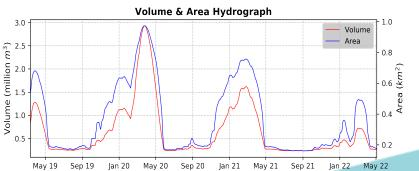
	GSI data	External data
Max Depth (m)*	4.65	
Max Stage (mAOD)	24.65	
Max Volume (m <sup>3</sup> )	2,930,937	
Max Area (m²)	973,042	
Date Occurred	27 Mar, 2020	

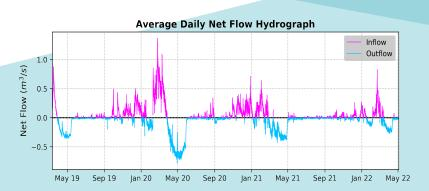


Distribution of Average Daily Net Flows (data from empty periods is omitted)









Geological Survey Ireland is a division of the Department of the Environment, Climate and Communications