



## **Monitoring Station Data Sheet**

## Labane, County Galway

## **Station Details**

Site Name	Labane	
County	Galway	
X,Y (ITM)	546228, 710182	
Site ID	29078	
Monitoring Type	GSI ACTIVE TELEMETRY	
URL	https://gwlevel.ie/?place=00017_001_tl_gs	
Monitoring Period	03 Dec, 2016 - Ongoing	
Current Logger Datum	19.5 mAOD	
Lowest Known Elevation	19.5 mAOD	



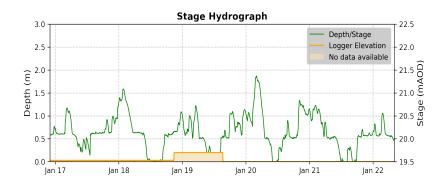


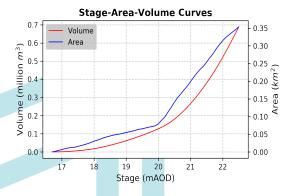
## **Peak Flood Observations**

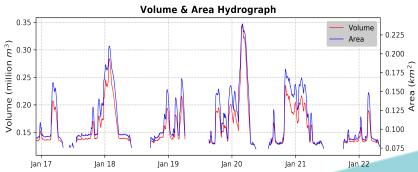
Details of the highest levels recorded by Geological Survey Ireland or external organisations (if available)

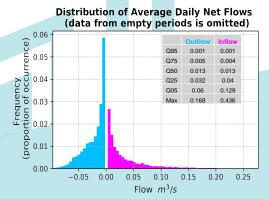
	GSI data	External data
Max Depth (m)	1.87	2.54
Max Stage (mAOD)	21.37	22.04*
Max Volume (m³)	347,308	534,248
Max Area (m²)	239,542	318,259
Date Occured	02 Mar, 2020	Winter 15/16

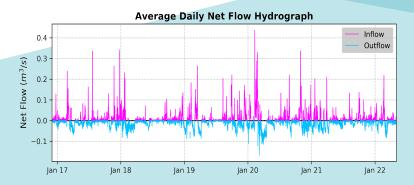
<sup>\*</sup>Source: Gort Flood Relief Scheme, historic flood levels report. Ryan Hanley June 2018











Geological Survey Ireland is a division of the Department of the Environment, Climate and Communications