



Monitoring Station Data Sheet

Brean Drum, County Roscommon

Station Details

Site Name	Brean Drum	
County	Roscommon	
X,Y (ITM)	578352, 801125	
Site ID	W54006	
Monitoring Type	GSI NON-ACTIVE	
URL		
Monitoring Period	28 Jun, 2017 - 22 May, 2018	
Current Logger Datum	65.69 mAOD	
Lowest Known Elevation	65.57 mAOD	

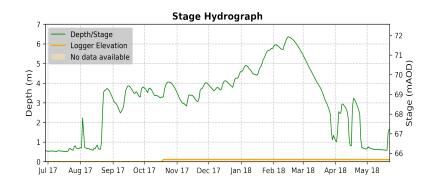


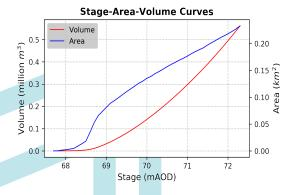


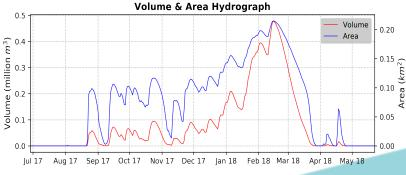
Peak Flood Observations

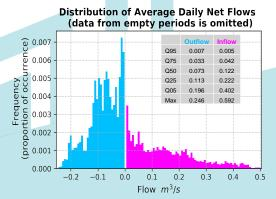
Details of the highest levels recorded by Geological Survey Ireland or external organisations (if available)

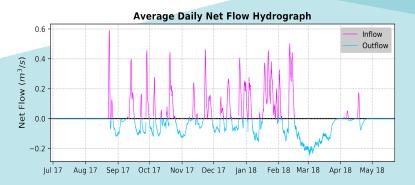
	GSI data	External data
Max Depth (m)*	6.36	
Max Stage (mAOD)	71.93	
Max Volume (m³)	479,097	
Max Area (m²)	215,096	
Date Occurred	15 Feb, 2018	











Geological Survey Ireland is a division of the Department of the Environment, Climate and Communications