



Monitoring Station Data Sheet

Carrowreagh, County Roscommon

Station Details

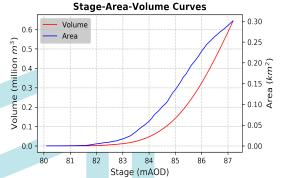
Site Name	Carrowreagh	
County	Roscommon	
X,Y (ITM)	578510, 775190	
Site ID	W54009	
Monitoring Type	GSI NON-ACTIVE	
URL		
Monitoring Period	18 Nov, 2016 - 24 Aug, 2020	
Current Logger Datum	78.64 mAOD	
Lowest Known Elevation	78.44 mAOD	



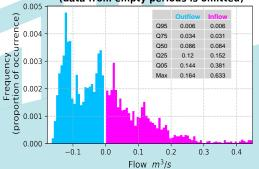
Peak Flood Observations

Details of the highest levels recorded by Geological Survey Ireland or external organisations (if available)

	GSI data	External data
Max Depth (m)*	8.2	
Max Stage (mAOD)	86.64	
Max Volume (m ³)	483,948	
Max Area (m ²)	270,633	
Date Occurred	18 Feb, 2018	

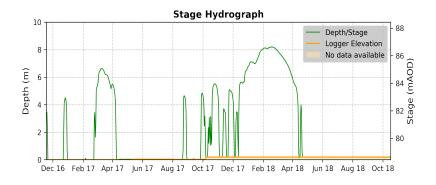


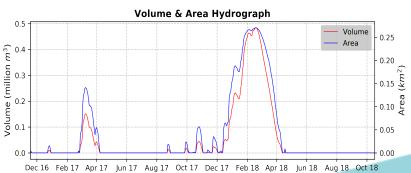
Distribution of Average Daily Net Flows (data from empty periods is omitted)

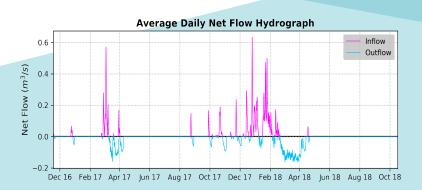












Geological Survey Ireland is a division of the Department of the Environment, Climate and Communications