

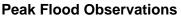


## **Monitoring Station Data Sheet**

Four Roads, County Roscommon

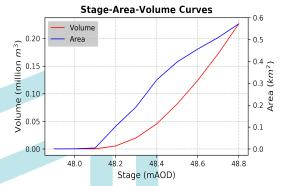
## **Station Details**

Site Name	Four Roads	
County	Roscommon	
X,Y (ITM)	583930, 751730	
Site ID	W54010	
Monitoring Type	GSI NON-ACTIVE	
URL		
Monitoring Period	18 Nov, 2016 - 20 Aug, 2019	
Current Logger Datum	47.75 mAOD	
Lowest Known Elevation	47.68 mAOD	

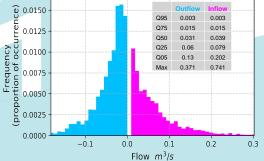


Details of the highest levels recorded by Geological Survey Ireland or external organisations (if available)

	GSI data	External data
Max Depth (m)*	1.04	
Max Stage (mAOD)	48.72	
Max Volume (m <sup>3</sup> )	182,650	
Max Area (m²)	521,051	
Date Occurred	01 Feb, 2018	

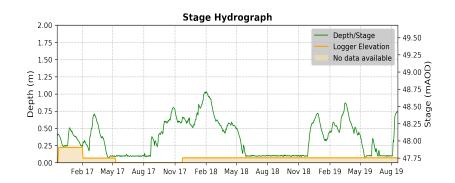


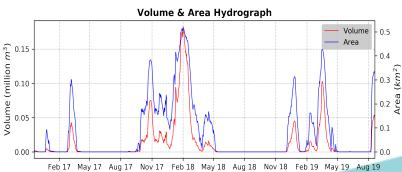
Distribution of Average Daily Net Flows (data from empty periods is omitted)

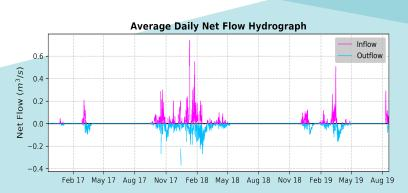












Geological Survey Ireland is a division of the Department of the Environment, Climate and Communications