



Monitoring Station Data Sheet

Lisduff, County Roscommon

Station Details

Site Name	Lisduff	
County	Roscommon	
X,Y (ITM)	584220, 755730	
Site ID	W54011	
Monitoring Type	GSI NON-ACTIVE	
URL		
Monitoring Period	18 Nov, 2016 - 15 Aug, 2018	
Current Logger Datum	47.71 mAOD	
Lowest Known Elevation	47.66 mAOD	

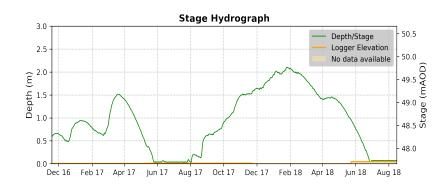


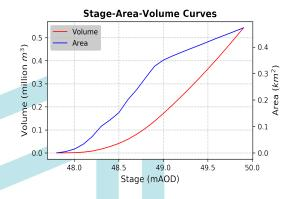


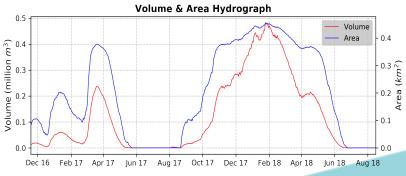
Peak Flood Observations

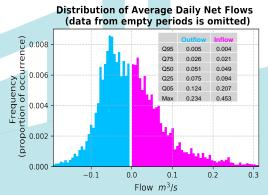
Details of the highest levels recorded by Geological Survey Ireland or external organisations (if available)

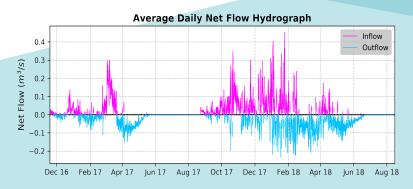
	GSI data	External data
Max Depth (m)*	2.11	
Max Stage (mAOD)	49.77	
Max Volume (m³)	483,724	
Max Area (m²)	455,830	
Date Occurred	26 Jan, 2018	











Geological Survey Ireland is a division of the Department of the Environment, Climate and Communications