



Monitoring Station Data Sheet

Lough Croan, County Roscommon

Station Details

Site Name	Lough Croan	
County	Roscommon	
X,Y (ITM)	587980, 749520	
Site ID	W54012	
Monitoring Type	GSI NON-ACTIVE	
URL		
Monitoring Period	18 Nov, 2016 - 15 Aug, 2018	
Current Logger Datum	67.07 mAOD	
Lowest Known Elevation	67.0 mAOD	

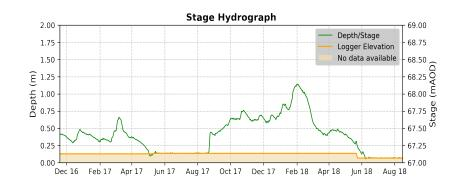


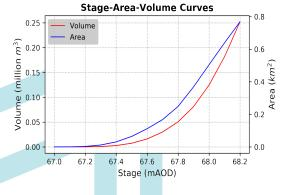


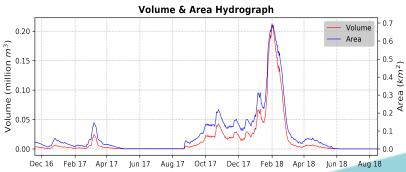
Peak Flood Observations

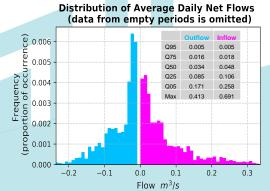
Details of the highest levels recorded by Geological Survey Ireland or external organisations (if available)

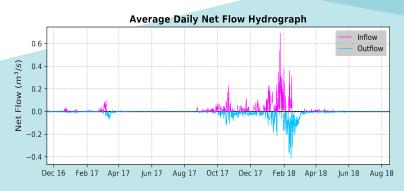
	GSI data	External data
Max Depth (m)*	1.14	
Max Stage (mAOD)	68.14	
Max Volume (m³)	212,922	
Max Area (m²)	696,376	
Date Occurred	01 Feb, 2018	











Geological Survey Ireland is a division of the Department of the Environment, Climate and Communications