



## **Monitoring Station Data Sheet**

## **Belclare, County Galway**

## **Station Details**

Site Name	Belclare	
County	Galway	
X,Y (ITM)	537999, 749917	
Site ID	W59024	
Monitoring Type	GSI NON-ACTIVE	
URL		
Monitoring Period	22 Jun, 2017 - 29 Jul, 2019	
Current Logger Datum	24.76 mAOD	
Lowest Known Elevation	24.47 mAOD	



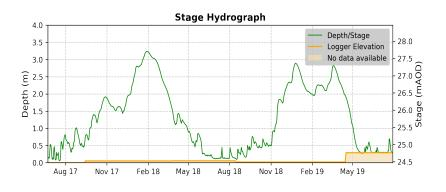


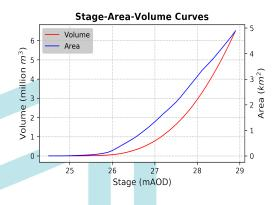
## **Peak Flood Observations**

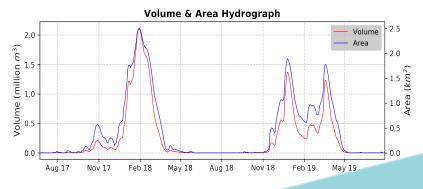
Details of the highest levels recorded by Geological Survey Ireland or external organisations (if available)

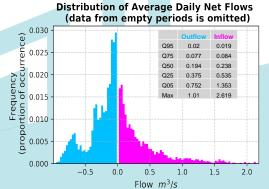
	GSI data	External data
Max Depth (m)	3.24	4.03
Max Stage (mAOD)	27.71	28.5*
Max Volume (m³)	2,123,581	4,725,325
Max Area (m²)	2,514,495	4,049,500
Date Occured	30 Jan, 2018	Winter 15/16

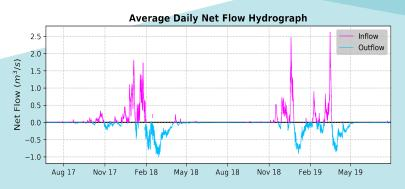












Geological Survey Ireland is a division of the Department of the Environment, Climate and Communications