



## **Monitoring Station Data Sheet**

## Rathbaun, County Galway

## **Station Details**

Site Name	Rathbaun	
County	Galway	
X,Y (ITM)	534312, 761103	
Site ID	W59037	
Monitoring Type	GSI NON-ACTIVE	
URL		
Monitoring Period	29 Jun, 2017 - 14 Aug, 2018	
Current Logger Datum	31.76 mAOD	
Lowest Known Elevation	31.67 mAOD	

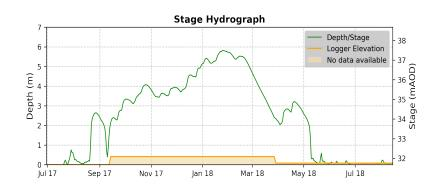


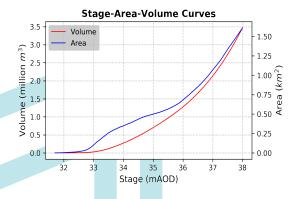


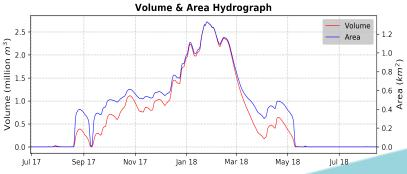
## **Peak Flood Observations**

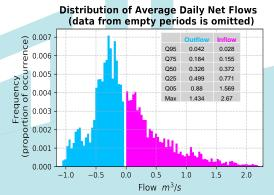
Details of the highest levels recorded by Geological Survey Ireland or external organisations (if available)

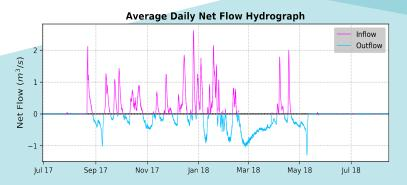
	GSI data	External data
Max Depth (m)*	5.82	
Max Stage (mAOD)	37.49	
Max Volume (m³)	2,720,200	
Max Area (m²)	1,330,292	
Date Occurred	26 Jan, 2018	











Geological Survey Ireland is a division of the Department of the Environment, Climate and Communications