



## **Monitoring Station Data Sheet**

## **Knockaunroe**, County Clare

## **Station Details**

| Site Name              | Knockaunroe                 |  |
|------------------------|-----------------------------|--|
| County                 | Clare                       |  |
| X,Y (ITM)              | 531567, 693882              |  |
| Site ID                | W64007                      |  |
| Monitoring Type        | GSI NON-ACTIVE              |  |
| URL                    |                             |  |
| Monitoring Period      | 30 Nov, 2016 - 10 Sep, 2020 |  |
| Current Logger Datum   | 25.97 mAOD                  |  |
| Lowest Known Elevation | 25.0 mAOD                   |  |

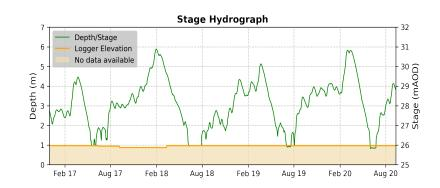


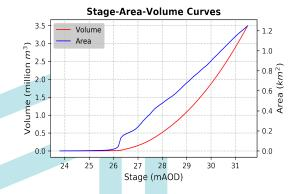


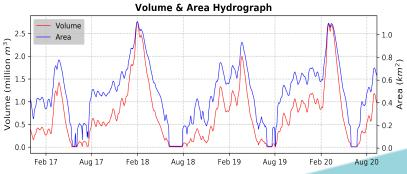
## **Peak Flood Observations**

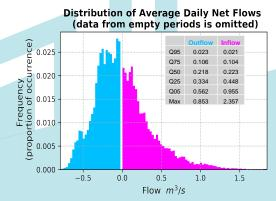
Details of the highest levels recorded by Geological Survey Ireland or external organisations (if available)

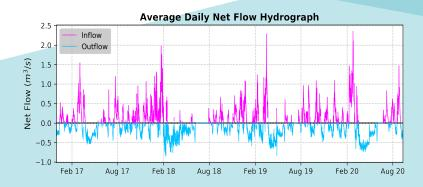
|                  | GSI data     | External data |
|------------------|--------------|---------------|
| Max Depth (m)*   | 5.88         |               |
| Max Stage (mAOD) | 30.88        |               |
| Max Volume (m³)  | 2,756,007    |               |
| Max Area (m²)    | 1,113,730    |               |
| Date Occurred    | 01 Feb, 2018 |               |











Geological Survey Ireland is a division of the Department of the Environment, Climate and Communications